


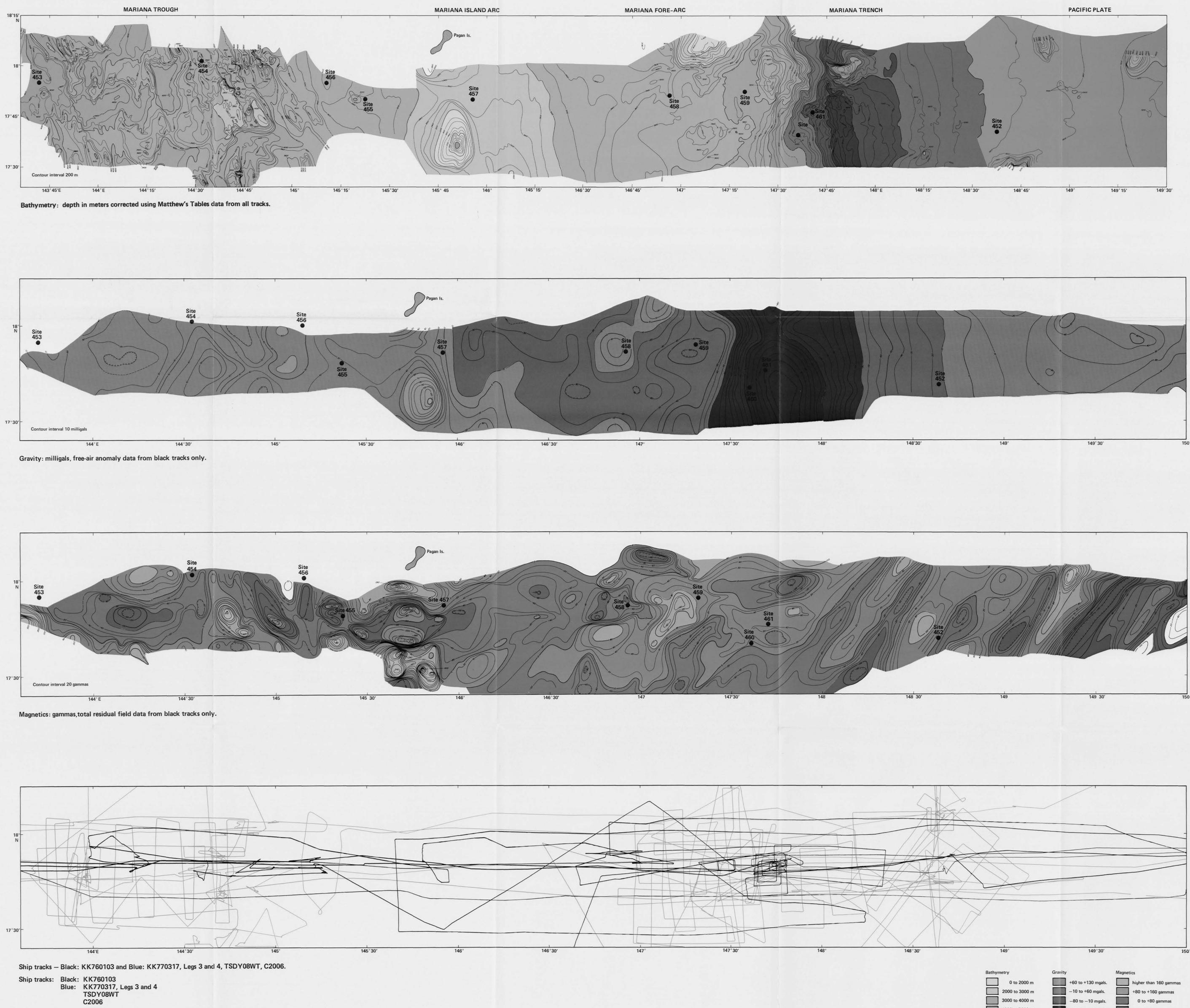
## Volume 60: Chapter 3: Plate 1. Mariana Island arc near 18°N geophysical maps. Underway geophysics - Leg 60 and related surveys.













3000 to 4000 m 4000 to 5000 m 5000 to 6000 m 6000 to 7000 m 7000 to 8000 m greater than 8000 m





+80 to +160 gammas 0 to +80 gammas -220 to -150 mgals. -160 to -80 gammas lower than -160 gammas

150°