# Shipboard Scientific Party<sup>2</sup>

# **HOLE 487**

Table 1. Coring summary, Hole 487.

Date occupied: 24 March 1979		Cored Interval below Bottom	Cored	Recov	ered	
Date departed: 27 March 1979	Core	(m)	(m)	(m)	(%)	Remarks
Time on hole: 63.2 hours	1	0.0-1.0	1.0	0.26	26	Gray mud
Position: 15°51.21'N; 99°10.52'W	2	1.0-10.5	9.5	9.03	95	Gray mud
1 Oshion. 15 51.21 14, 99 10.52 W	3	10.5-20.0	9.5	8.03	85	Gray mud
Water depth (sea level; corrected m, echo-sounding): 4764	4	20.0-29.5	9.5	tr	-	Gray mud
	5	29.5-39.0	9.5	4.52	48	Gray mud
Water depth (rig floor; corrected m, echo-sounding): 4774	6	39.0-48.5	9.5	5.17	54	Gray mud
Detter filt (m. d. 11 - L. ). (777	7	48.5-58.0	9.5	6.04	64	Gray mud
Bottom felt (m, drill pipe): 4777	8	58.0-67.5	9.5	8.63	91	Gray mud
Penetration (m): 181.7	9	67.5-77.0	9.5	9.55	101	Gray mud
renetiation (m). 101.7	10	77.0-86.5	9.5	9.68	102	Gray mud
Number of cores: 21	11	86.5-96.0	9.5	6.30	66	Gray mud
	12	96.0-105.5	9.5	6.71	71	Gray mud
Total length of cored section (m): 181.7	13	105.5-115.0	9.5	6.54	69	Gray mud
Total core recovered (m): 119.9	14	115.0-124.5	9.5	5.38	57	Brown clay
Total core recovered (iii): 119.9	15	124.5-134.0	9.5	9.59	101	Brown clay
Core recovery (%): 66	16	134.0-143.5	9.5	6.27	66	Brown clay
	17	143.5-153.0	9.5	2.36	25	Brown clay
Oldest sediment cored:	18	153.0-162.5	9.5	9.20	97	Brown clay
Depth sub-bottom (m): 170	19	162.5-172.0	9.5	4.82	51	Change in drilling resistance
Nature: Brown clay	20	172.0-181.5	9.5	1.70	18	at 171 meters interpreted as
Age: Late Miocene	21	181.5-190.5	9.5	0.20	2	initial contact with basement.
Basement:				119.38	63	Basalt recovered in Cores 20 and 21 only.

depths as the crust moved away from the ridge crest. The oldest hemipelagic sediments may have been deposited 100 km from the trench axis and at an elevation approximately 1000 meters above the present trench floor. The sedimentation rate increased rapidly in the upper units, attaining its current level of 126 m/m.y. about 30 km from the trench.

Figure 1 summarizes findings at Site 487.

## **BACKGROUND AND OBJECTIVES**

The hypothesis on accretion predicts that sediment deposited on oceanic crust will be scraped off and, together with trench and lower slope sediments, incorporated into the inner trench walls. In addition, some sediment may be carried into the subduction zone beneath the accretionary zone and either underplate that zone or be consumed in the subduction process.

Understanding the partitioning of sediment flux during subduction depends on recognition of the provenance of accretionary zone sediments. It is thus important to obtain samples of unaltered sediments from the different depositional environments in order to recognize their altered equivalents. Site 487 addresses this problem as it samples the unaccreted pelagic and hemipelagic sediment from the oceanic crust seaward of the trench (Fig. 2).

The specific objective at Site 487 was the coring of pelagic and hemipelagic sediment section and underlying oceanic basement. These cores provide a reference section for use in determining the amount of the oceanic crustal pelagic-hemipelagic sediment input into the ac-

#### sement:

Depth sub-bottom (m): 171 Nature: Basalt

Principal results: Site 487 drilling penetrated 171 meters of sediments before bottoming in basalt of late Miocene age (Table 1). The near-absence of carbonate microfossil remains suggests deposition of the entire sequence below the carbonate compensation depth (CCD) despite deposition of the lowermost part of the section at or near the crest of the East Pacific Rise. Paleomagnetic polarity measurements were consistent with paleontological data and significantly improved the precision with which the section was dated.

The sedimentary section consisted of Quaternary hemipelagic gray mud 105 meters thick overlying upper Miocene-Pliocene pelagic brown clay.

Sedimentation rates in the lower unit were a relatively high 29 m/m.y. near the ridge crest but diminished to 7 m/m.y., which may be due in part to carbonate solution with increasing water

Initial Reports of the Deep Sea Drilling Project, Volume 66.

<sup>&</sup>lt;sup>2</sup> Joel S. Watkins (Co-Chief Scientist), Gulf Research and Development Company, Houston, Texas (present address: Geology and Interpretation Department, Exploration and Production Division, Gulf Science and Technology Company, Pittsburgh, Pennsylvania); J. Casey Moore (Co-Chief Scientist), Earth Sciences Board, University of California, Santa Cruz, California; Steven B. Bachman, Department of Geology, University of California, Davis, California (present address: Department of Geological Sciences, Cornell University, Ithaca, New York); Floyd W. Beghtel, Phillips Petroleum Company, Bartlesville, Oklah Arif Butt, Institut und Museum für Geologie und Paläontologie, Universität Tübingen, Tü-Am but, institut una russenti fui Georgie una rassicionario en la conservationa de la Drilling Project, Scripps Institution of Oceanography, La Jolla, California; Jeremy K. Leggett, Department of Geology, Imperial College of Science and Technology, London, United Kingdom; Neil Lundberg, Earth Sciences Board, University of California, Santa Cruz, California; Kenneth J. McMillen, Geophysics Laboratory, Marine Science Institute, University of Texas, Galveston, Texas (present address: Geology and Interpretation Department, Exploration and Production Division, Gulf Science and Technology Company, Pittsburg, Pennsylvania); Nobuaki Niitsuma, Institute of Geosciences, Shizuoka University, Oya, Shizuoka, Japan; Les E. Shephard, Department of Oceanography, College of Geosciences, Sindoxa, Japan, Les E. Siepinau, peparatient of Oceanography, College of Ocosciences, Texas A&M University, College Station, Texas (present address: Sanddress: Mandia National Labora-tories, Division 4536, Albuquerque, New Mexico); Jean-François Stephan, Départment de Géotectonique, Université Pierre et Marie Curie, Paris, France; Thomas H. Shipley, Scripps Institution of Oceanography, University of California at San Diego, La Jolla, California; and Herbert Stradner, Geologische Bundesanstalt, Vienna, Austria.

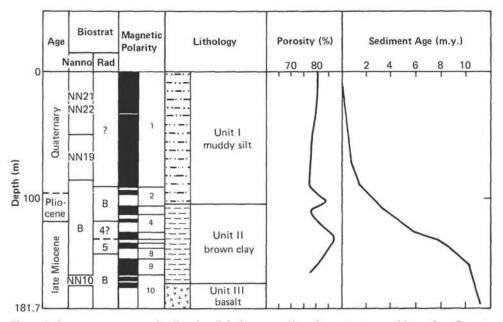


Figure 1. Summary age, nannofossil and radiolarian zones (4 = Ommatartus penultimus, 5 = O. antepenultimus, B = barren), magnetic polarity zones (black = normal polarity), lithology, porosity, and age-depth relationships of sediments recovered at Site 487. Slope of age-depth curve equals sediment accumulation rate uncorrected for compaction. (Radiolarian and nannofossil boundaries are based on Berggren and Van Couvering [1974] and paleomagnetic ages on Ryan et al. [1974].)

cretionary zone section relative to input from trench wedge turbidites, the downslope apron, and slope basins.

In a broader context, data from Site 487 help resolve the problem of consumption of sediments during the subduction process. Volume, age, and type of sediment overlying oceanic crust coupled with similar information from the trench and slope permit estimation of the sediment budget during the accretionary process, an essential consideration in estimating relative amounts of sediment being accreted and consumed.

In addition to contributing to determination of the sediment budget, Site 487 cores serve as a baseline for observations of dewatering, compaction, tectonic alteration, and diagenesis of accretionary zone sediments. Alteration of accretionary zone sediments is thought to be broadly time-progressive, and, if the imbricate thrust model of accretion is correct, sediment alteration and age will increase progressively up the slope. Without baseline data for unaltered sediments from trench and oceanic crust sites, measurement of sediment alteration becomes relative rather than absolute. Baseline data are particularly important near the base of the slope where slight increases in seismic velocities relative to velocities in unaltered sediments may indicate subtle alteration.

On a regional basis, Site 487 lithologies, ages, and faunal assemblages provide a record of the history and evolution of the northern Cocos Plate. Site 487 cores give the age of oceanic crust, environments of deposition, and sediment accumulation rates, all of which are important to the reconstruction of the geologic history of the region.

Finally, Site 487 cores contribute to a subsidiary objective of Leg 66 drilling—the investigation of gas hydrates in the accretionary zone. The source of the methane, from which the hydrates are thought to derive, remains unclear. They could derive from alteration of organic matter entrapped by trench turbidites, organic matter enclosed by oceanic mantling sediments, or from primary methane production from within oceanic crust. Determination of content and isotopic composition of organic matter within trench and crust sediments will constrain methane source models.

### **OPERATIONS**

Moving the *Challenger* to the beacon drop point 4 miles southwest of Site 486 over a small basin of relatively thin sediments required  $2\frac{1}{2}$  hours. The beacon was dropped at 1338 hours on March 24, and the pipe trip began an hour later after seismic gear had been retrieved and positioning established. A  $2\frac{1}{4}$ -hour pressure core barrel test was conducted during the pipe trip.

A mudline punch core established water depth at 4777 meters, whereas the PDR reading was 4774 meters. The coarse, loose sands we encountered at Site 486 were absent at the new location, and continuous coring proceeded in soft mud. The sediment changed little in character with depth; the much older material at the basement contact was only semiconsolidated. We hit weathered rubbly basalt at approximately 171 meters BSF.

After about 10 meters of basalt had been cored, a breakdown and loss of power to the Bowen hydraulic system halted operations. Although we needed two additional cores to provide sufficient basalt penetration for meaningful well logs, we terminated operations without logging when, after 5 hours, the electrical problem had still not been solved. We recovered the drill string, and the vessel got underway at 0450 hours, March 27, 1979.

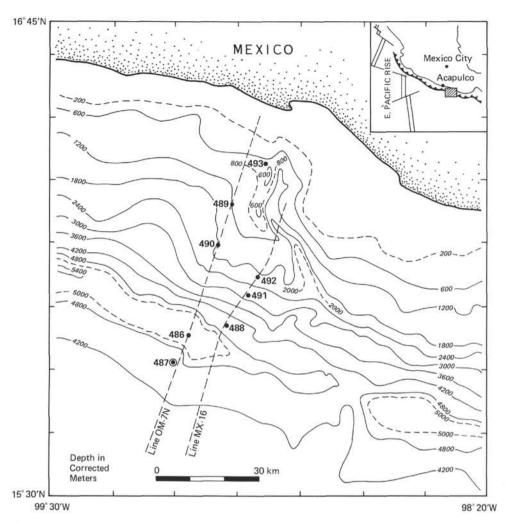


Figure 2. Location of Site 487 and site survey reflection lines.

## LITHOLOGIC SUMMARY

Hole 487 penetrated about 171 meters of unconsolidated pelagic and hemipelagic sediments and about 20 meters of basaltic basement. Two units (from top to base), 1 and 2, can be distinguished in the sedimentary sequence (Fig. 3; Chart 1, back pocket):

Unit 1, Quaternary (Cores 1-12, 0-105.5 m subbottom), is composed mainly of gray hemipelagic mud (locally muddy silt). Smear slides and grain-size analysis show the silt fraction usually between 20% and 60%. Both silt and clay material are dominantly quartz, feldspars, and mica. Calcareous and siliceous microfossils are present.

Unit 2, upper Miocene and Pliocene (Cores 13-19, 105.5-171.0 m sub-bottom), is composed mainly of brown pelagic clay (65 m thick), except in Core 13, where gray clay represents the transition between Unit 1 and Unit 2. In smear slides the dominantly brown clay accounts for more than 95% (silt = 5%) of the material. Zeolites (phillipsite?) are present and may form small nodules. Microfossils are exclusively siliceous in the uppermost Miocene-Pliocene section, and calcareous microfossils (pelagic foraminifers and coccoliths) reap-

pear in the lower part of the upper Miocene section immediately above the basement.

The contact between the two units is evident from both the change in color (gray above, brown below) and the silt/clay ratio observed in smear slides.<sup>3</sup>

Both sedimentary units contain ash layers; at least two have been identified in the Miocene-Pliocene unit and five in the Quaternary unit. Volcanic glass is present in minor amounts throughout most of the section.

The following are our three main conclusions:

1) Middle Miocene age, suggested for the oceanic crust by magnetic anomalies (Lynn and Lewis, 1976, Fig. 2), is consistent with recovery of upper Miocene sediments above the presumed basement.

2) Discrete ash layers and minor amounts of volcanic glass throughout the section (Fig. 4) probably represent the effects of active volcanism in western Mexican borderlands during the Oligo-Miocene (andesites and ignimbrites of the Sierra Madre Occidental and Sierra Madre del Sur) and Plio-Quaternary (andesites and basalts of the Trans-Mexican Neovolcanic Belt and

 $<sup>^{3}</sup>$  In Unit 2, data from grain-size analysis have not been used; see explanation in the Introductory Notes.

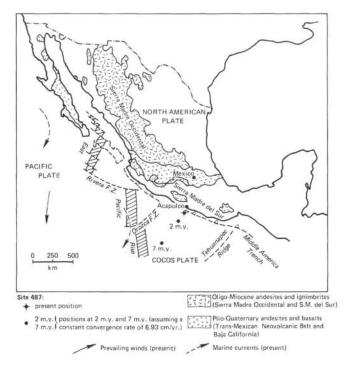


Figure 4. Possible sources for the ash layers at Site 487 (data on relative motion between North American Plate and Cocos Plate are from Minster and Jordan, 1978).

eastern border of Baja California; Tardy, 1977). Northerly prevailing winds and north-to-south and northwestto-southeast ocean currents may account for the ash dispersal, even though Site 487 may have been about 400 km southwest of its present position in the late Miocene (see the following). A west-southwest source (from former volcanic islands) cannot be totally excluded, particularly for the upper Miocene section of Site 487 when it was near the East Pacific Rise.

3) The evolution of the sedimentary sequence from base to top reflects the horizontal passage from an oceanic pelagic environment (ridge axis, ridge flank, ocean floor) to a hemipelagic environment adjacent to the trench.

If we assume (Minster and Jordan, 1978) a constant convergence rate of 6.93 cm/y. at 038° for the Cocos Plate, Site 487 can be relocated 7 and 2 Ma (Fig. 4). Prior to 7 Ma, the position of Site 487 is more difficult to determine because of uncertainties in direction and rate of spreading along the East Pacific Rise. The pelagic (Unit 2)-hemipelagic (Unit 1) facies change occurred 2 Ma. From 7 to 2 Ma, Site 487 moved from 485 to 140 km southwest of its present position. Brown pelagic clay accumulated during this time interval, although deposition began earlier-in middle (?) Miocene time. After 2 m.y., very fine terrigenous particles from the Mexican margin appear in the sediments. The percentage of silt increases to more than 5%, changing the pelagic clay to hemipelagic mud. At 0.3 Ma Site 487 was located about 20 km southwest of its present position. Sediment from that period of deposition shows more than 20% silt, owing to proximity to the trench with its continual turbidite flow. Later, when it reached the present trench, Site 487 was covered by sandy sediments.

## BIOSTRATIGRAPHY

Site 487, located seaward of the Middle America Trench, was drilled to basement through a complete upper Miocene to Quaternary hemipelagic and pelagic sequence. Because of dissolution below the CCD, the pelagic sequence contains no calcareous microfossils. Some (possibly reworked) planktonic foraminifers and calcareous nannoplankton at the base of Site 487 indicate late Miocene deposition. Calcareous microfossils occur in the hemipelagic Quaternary section from Cores 1 to 9, possibly preserved because of more rapid burial by terrigenous sediments. Radiolarians occur sporadically throughout the section at Site 487 and are the only microfossil group used to zone much of the pelagic and hemipelagic interval from Cores 9 through 18.

#### **Calcareous Nannoplankton**

Quaternary calcareous nannoplankton occur in meager quantities from Cores 1 to 10. The dominant genus in all the assemblages is *Gephyrocapsa* with *G. oceanica* and *G. omega*.

Cores 1 to 7 are assigned to the G. oceanica nannoplankton zone (NN20) in the late part of the Quaternary. These nannoplankton assemblages were deposited after the extinction of Emiliania annula (= Pseudoemiliania lacunosa). Cores 8 to 10 are assigned to the G. caribbeanica subzone of the G. doronicoides Zone (Bukry, 1973) or the Pseudoemiliania lacunosa Zone (NN19) of the standard nannoplankton zonation (Martini, 1971). The latter zonal nannofossil is very rare among the dominant Gephyrocapsa coccoliths. In addition to E. annula and the Gephyrocapsa species G. oceanica, there are G. caribbeanica and G. doronicoides. There are also rare Helicosphaera carteri and a few reworked Mesozoic coccoliths (Watznaueria barnesae). The G. doronicoides nannoplankton zone of Bukry extends from the higher part of the early Quaternary to the middle Quaternary. Nannoplankton from the earliest Quaternary and Pliocene are not present.

The soupy and sandy parts of Cores 19 and 20 contain late Miocene nannoplankton. Discoasters and coccoliths are partly etched, partly overgrown. The assemblages contain *Discoaster exilis*, *D. variabilis*, *D. calcaris*, *D. bollii*, *D. stellulus*, *D. pentaradiatus*, *Sphenolithus abies*, *Triquetrorhabdulus rugosus*, and common *Coccolithus miopelagicus*, *Cyclicargolithus floridanus*, and *Coronocyclus* sp. (= ?*Craspedolithus ragulus*.) The age assignment for this nannoplankton assemblage, which may be reworked, is late Miocene nannoplankton zone NN9/NN10. Those parts of the cores that are clayey and layered do not contain a calcareous fraction and are barren also in respect to siliceous phytoplankton.

## Foraminifers

At Site 487, Cores 1 through 13 contain a dark greenish gray silty mud facies and Cores 14 through 18 a brown clay overlying basaltic basement. The sediments of Site 487 are very poor in foraminifers; the brown clay is barren of calcareous microfossils, although some radiolarians, fish teeth, and sponge spicules occur. Interestingly, in Cores 19 and 20 a few well-preserved planktonic foraminifers were recovered.

The paucity of planktonic foraminifers and lack of index species do not permit us to apply the standard foraminiferal zonation. Nevertheless, the following species indicate a Quaternary age for Cores 1 through 8: *Globorotalia tumida, G. menardii, Globigerinoides triloba, G. ruber, Neogloboquadrina humerosa, Globigerina falconensis,* and *Orbulina universa.* These foraminifers represent a tropical assemblage identical to the assemblage in the trench fill sediments at Site 486.

The planktonic foraminifers recovered in the sand fraction of Samples 487-19-3, 100-110 cm and 487-20-1, 138-140 cm indicate late Miocene age for Cores 19 and 20. Important species include *Globorotalia acostaensis*, *G. continuosa*, *Globigerina venezuelana*, *G. nepenthes*, *Globoquadrina altispira*, and *Orbulina* sp.

#### **Depositional Environment**

Benthic foraminifers indicate reworked slope (bathyal) faunal associations. They were probably displaced by bottom currents or turbidity currents and redeposited at the present abyssal depth. Some of the typical forms are Melonis pompilioides, Gyroidina aff. soldanii, Pullenia bulloides, Oridorsalis umbonatus, Cibicidoides, and Pseudonodosaria.

Absence of planktonic foraminifers in the lower part of the section (brown clay) at Site 487 indicates that they were dissolved below the CCD during the Miocene-Pliocene. Occurrence of some well-preserved planktonic foraminifers in soupy portions of Cores 19 and 20 suggests that they were redeposited or that deposition occurred above the CCD at a ridge near the East Pacific Rise. During the plate movement the site probably subsided below the CCD. During the Quaternary, however, sporadic occurrences of planktonic foraminifers along with some calcareous benthic foraminifers (see the foregoing) suggest that these calcareous fossils escaped dissolution by rapid burial below the CCD by turbidity currents. The high sedimentation rate increase during the Quaternary is consistent with this hypothesis.

## Radiolarians

Radiolarians at Site 487 are common to abundant in the upper part of the hole down to Core 7, but from Cores 7 through 12 they are rare to few. Below Core 12 radiolarians are absent to just above the base of Core 14, then rare through Core 17. From Core 17 to Core 19 only a few are present. Preservation of radiolarians is good in the upper part of Site 487 to Core 13 and in Cores 16 and 17 but poor elsewhere. These changes in abundance and preservation correlate with changes in sedimentation and sedimentation rate. Abundant, wellpreserved radiolarians occur in greenish gray silty mud in Cores 1 through 5; fewer but still well-preserved radiolarians occur in Cores 6 through 12, where the silt content of the sediment decreases. Red and dark brown

clays contain very few well-preserved radiolarians. Some red clay and all the gray clay below Core 12 are barren of radiolarians or contain only a few broken pieces of robust orosphaerid mesh. Increased abundance and better radiolarian preservation in the gray mud in Cores 1 through 12 might be due to rapid burial with terrigenous sediment, which hinders seafloor silica dissolution. The increased radiolarian abundance in Cores 1 through 5 might be due to (1) changes in productivity at the core site because of an increase in productivity in the east Pacific in the late Quaternary or because of movement of the core site on the Cocos Plate to a high productivity upwelling zone close to Mexico or to (2) an increase in the amount of resedimented Quaternary radiolarians originating on the inner slope and carried out by turbidity currents. The coincidence of the increase in radiolarian abundance with an increase in the silt content of the sediment supports the resedimentation hypothesis, but the abruptness of the abundance change and the loss of open ocean radiolarians such as Collosphaera tuberosa suggest a change in productivity due to upwelling.

The radiolarian biostratigraphy is summarized in Figure 1. The upper portion of Site 487 contains a Quaternary fauna, but because C. tuberosa and Buccinosphaera invaginata are absent, Nigrini's (1971) zonation cannot be applied to Cores 1 through 7. C. tuberosa is present only in Sample 487-6, CC. Sample 487-9.CC marks the last occurrence of Axoprunum angelinum (0.4 Ma, Hays, 1970). Core 13 and the upper part of Core 14 are barren of radiolarians. Because of the presence of Ommatartus avitus and the absence of O. penultimus, Sample 487-14, CC may be in the Spongaster pentas Zone (Pliocene). The Quaternary/Pliocene boundary is between Samples 487-12,CC and 14,CC. Because of the presence of Stichocorys delmontensis, possible early forms of O. avitus, and the absence of O. hughesi (Riedel and Sanfilippo, 1971; Dinkelman, 1973), we assign Sample 487-15-3, 59-61 cm to the O. penultimus Zone (upper Miocene). We infer from the abundance of O. hughesi (Dinkelman, 1973) that Cores 16 and 17 are all probably in the O. antepenultimus Zone (upper Miocene). This places the boundary between the O. penultimus and O. antepenultimus zones (8.7 Ma) at 130 meters. Below Core 17 a very few radiolarians indicate continuation of the O. antepenultimus Zone to the base of Core 19, immediately above oceanic basement.

## SEDIMENT ACCUMULATION RATES

A sedimentation rate curve for Site 487, based on biostratigraphic data and paleomagnetic reversals, is shown in Figure 5. The average sediment accumulation rate of the gray mud in Cores 1 to 10 is 126 m/m.y.; the rate in the interval of gray mud and reddish brown clay decreases to 7 m/m.y.; and below Core 18 the rate increases in the dark brown clay to 29 m/m.y.

# PALEOMAGNETISM

Quaternary and Neogene sediments and rocks at Site 487 recorded a geomagnetic field reversal sequence that

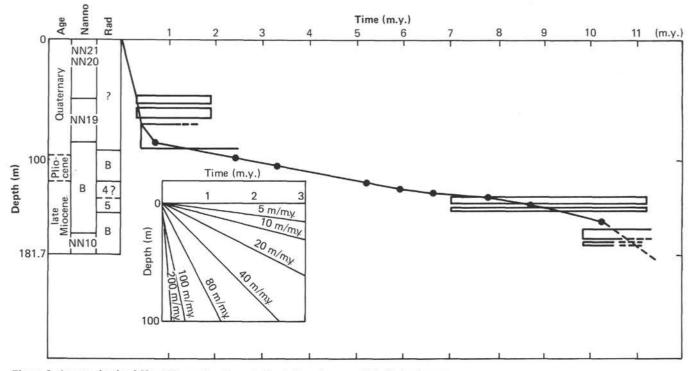


Figure 5. Age vs. depth of Site 487 samples. Boxes indicate faunal ranges. B indicates barren.

can be correlated with Brunhes normal polarity epoch to Epoch 10 (Fig. 1).

Fifty-one samples from the less disturbed parts of each section below 15 meters sub-bottom were collected for investigation. Oriented samples were placed in a plastic vial (2.4 cm in inner diameter and 2.2 cm in length). Because the stepwise AF demagnetization results of selected samples indicated that an unstable component of remanent magnetization could be eliminated by 5 to 15 mT AF demagnetization, all sediment samples were routinely cleaned with 15 mT AF demagnetization (Niitsuma, this volume).

Intensity of remanent magnetization of sediments ranged from 0.4 to  $17.0 \times 10^{-6}$  emu/cc after 15 mT AF demagnetization. Inclinations of the upper half sequence are positive except for one horizon at 31.65 meters. Below 89 meters we find an alternating sequence of reversed and normal polarities (Fig. 1). The upper 88-meter sequence of normal polarity can be correlated to the Brunhes normal polarity epoch. This correlation is supported by nannoplankton and radiolarian fossil data. Below the section of Brunhes Epoch, the normal and reversed polarity sequences supplemented by radiolarian, nannoplankton, and foraminiferal data are correlated with Matuyama reversed polarity epoch to Epoch 10.

Three samples were taken from the largest pieces of basalt recovered in Core 20 (Pieces 2, 13, and 17) with minicore drill, 2.54 cm in diameter, and then sawed 2.2 cm of length. Piece 2 is the only one large enough not to have rotated significantly in the barrel. The intensity of natural remanent magnetization (NRM) is  $3.79 \pm 0.81 \times 10^{-3}$  emu/cc, and the mean demagnetizing field (MDF: the value of peak alternating field required to

reduce the intensity of remanence to half of NRM) was 35 to 65 mT. The direction of the remanence is stable and the change in both inclination and declination is less than 5°. The magnetic minerals in the basalt samples are titanomaghemite with titanomagnetite. The inclination of the largest piece of basalt is  $-28.8 \pm 0.2^{\circ}$ . These values are in fairly good agreement with the inclination of reversed axial dipole in the latitude of this site ( $I = -29.50^{\circ}$ ). Since the sand layer below the basalt contains the same microfossils as the brown pelagic clay above it, the basalt can be correlated with Epoch 10.

#### ORGANIC GEOCHEMISTRY

We carried out the shipboard organic geochemistry program by monitoring gases released in core liners, degasification of selected sediment samples, and visual inspection for fluorescence in split core.

## Gases

We observed no appreciable amounts of gas within the sedimentary sequence. No gas release was observed by expansion of the core in the core liner, nor was pressure buildup in the core caps detected. These observations indicate that pore fluids were below gas saturation at ambient conditions upon core retrieval. Degasification of sediments by high-speed blending and analysis of released gases showed no evidence of light hydrocarbons (C<sub>1</sub> to C<sub>5</sub>) or H<sub>2</sub>S. The actual amount of C<sub>1</sub> present was below the detection limit 10  $\mu$ l C/ml of sediment, with a gas-generating ratio < 10<sup>-4</sup>. The only gas detected was CO<sub>2</sub>, which varied from 3.9 to 38.1  $\mu$ l CO<sub>2</sub>/ml of sediment within the section cored. The amount of CO<sub>2</sub> released remained fairly constant with depth, showing a maximum near 119 meters, which can be correlated with a change in lithology from a gray hemipelagic mud to a brown pelagic clay (see Lithologic Summary).

## Fluorescence

Split cores showed no evidence of crude oil or bitumen impregnation. Fluorescent (white) droplets and superficial fluorescent stains observed on the surface of the Cores 1 and 8 and their core liners were probably due to contaminants from drilling fluids.

#### Organic Carbon, Nitrogen, and Carbonates

We observed neither evidence of organic gases nor spontaneous release of gases at this site. The only gas detected by forced degasification was  $CO_2$ .

C/N varies from 4.7 to 12.4. This is in the range for organic matter associated with recent sediments (Fairbridge, 1972) and suggests that the organic matter pressent in these sediments has a low degree of geothermal maturation. The decrease in C/N (Fig. 6) at about 100 meters corresponds to a change from hemipelagic gray mud (Unit 1) to brown pelagic clay (Unit 2). This difference in C/N may reflect a difference in composition of the original organic input into the sediment or differences in diagenetic processes. The higher C/N for Unit 1 corresponds to sediments deposited at relatively high sedimentation rates (approx. 130 m/m.y.), whereas the lower C/N for Unit 2 corresponds to sediments deposited at a much lower sedimentation rate.

The carbonate content remains below the detection limit (<0.05% CaCO<sub>3</sub>) throughout, suggesting deposition below the CCD and/or significant carbonate dissolution (Heath et al., 1977). These results are consistent with sparsity of calcareous fossils. The hydrogen content of the sediments varied from 0.83% to 1.17%. Low C/H (1.9–0.1) indicates that the major portion of the hydrogen detected is related not to the organic matter but to the residual water in minerals not liberated under the drying conditions used for the samples (12 hr. 105°/C).

#### Conclusions

We detected no evidence of organic gases and/or petroleum-related hydrocarbons at this site, nor did we observe spontaneous release of gas. The only gas detected by forced degasification was  $CO_2$ . The sediments have a low to intermediate organic potential, and the organic matter has a low degree of maturation.

# PHYSICAL PROPERTIES

Site 487 physical property analyses included porosity, wet bulk density, water content, compressional sound velocity, and undrained shear strength (Fig. 7). These were determined by standard DSDP procedures (Boyce, 1976). Physical properties of these hemipelagic and pelagic sediments display subtle variations with depth. Deviations from this trend are a result not of increased core disturbance but of changes in sedimentation rate and/or lithology.

## Porosity, Bulk Density, and Water Content

Porosity and water content trends vary inversely with bulk density. Porosity decreases from 80% near the surface to 75% at 158 meters. Water content increases from 50% at the sea floor to 58% at 12 meters. Below 12 meters water content is constant except for inflections at 103 meters and 134 meters. Bulk density increases from 1.35 Mg/m<sup>3</sup> at 3.3 meters to 1.44 Mg/m<sup>3</sup> at 158 meters.

## **Compressional Velocity**

Velocity increases from 1.45 km/s at 30 meters to a maximum of 1.535 km/s at 102.5 meters. Below this depth velocity remains relatively constant.

#### Shear Strength

Shear strength remains relatively constant at 15 kPa to a depth of 40 meters (Fig. 7). Values at greater depths scatter, the maximum value exceeding 100 kPa at 112 meters.

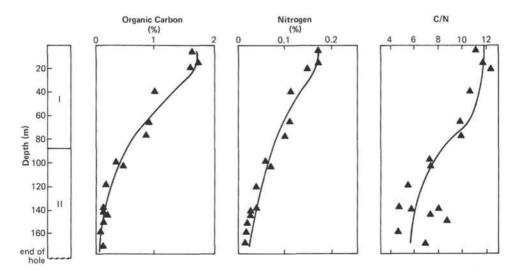


Figure 6. Organic carbon and nitrogen. (See Organic Geochemistry.)

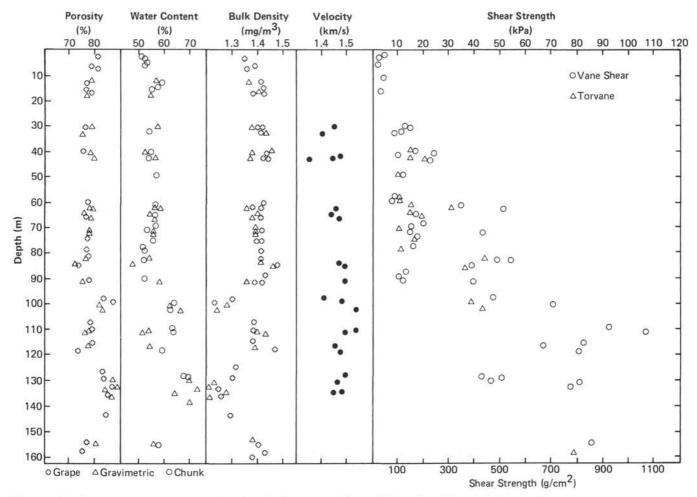


Figure 7. Physical properties summary profiles, Site 487. (See note on figure. This needs additional clarification.)

#### **IGNEOUS PETROGRAPHY**

Two meters of basalt fragments were recovered at Site 487. These rocks are principally fine-grained plagioclase-olivine phyric basalt, with minor amounts of aphyric basalt. The basalt is commonly variolitic, and the lowermost fragment we recovered is volcanic glass.

Plagioclase phenocrysts form up to 5% of the basalt and are as large as 4 mm across; olivine phenocrysts are rare, generally less than 1% of the rock, less than 1.5 mm across, and commonly altered to iddingsite and clays. Plagioclase and olivine phenocrysts often form glomeroporphyritic clusters, which are typically somewhat rounded, and plagioclase phenocrysts often contain abundant inclusions of glass blebs and rare euhedral crystals of chrome spinels. The groundmass is typically intersertal. It is composed of 3% to 10% olivine, as euhedral to subhedral crystals, occasionally at the centers of clusters of radiating plagioclase laths; 25% to 40% plagioclase, as euhedral to subhedral laths, acicular needles, and rare skeletal crystals; 20% to 35% clinopyroxene, generally very fine-grained, often forming dendritic intergrowths with fine titanomagnetite dust and minute plagioclase needles but also occasionally as small skeletal crystals; 2% titanomagnetite dust; and 15% to 35% glass, partially altered to palagonite and clays. Vesicles form less than 2% of the basalt and are generally partially filled by clays.

## CORRELATION OF SEISMIC REFLECTION AND DRILLING RESULTS

Site 487 lies in a small basin that trends parallel to the trench axis. Seismic reverberations in *Glomar Challenger* reflection data obscure primary sub-bottom reflections (Fig. 8). However, the multichannel seismic reflection profile Line OM-7N, about 1800 meters northwest of the site, shows a single reflection in the middle of the sedimentary section in the center of the basin that rises (within the section) on both the seaward and landward flanks of the basin (Fig. 9).

The prominent reflection within the sedimentary section occurs at about 0.07 s sub-bottom. It may be a receiver ghost effect masking reflections related to the geology. Other, weaker reflections occur at greater depths in the section southwest of the site as projected to this seismic line, but reverberations in the *Challenger* data make correlations impossible. No observed changes in mineralogy, grain size, or diagenesis would significantly affect acoustic impedance. The seismic reflection data thus express the monotonous nature of the drilled

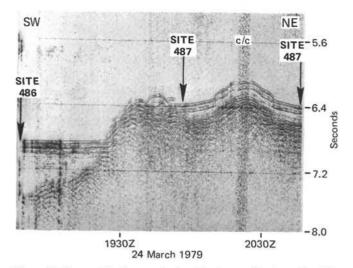


Figure 8. Glomar Challenger seismic reflection profile from Site 486 to Site 487. Arrows indicate site location; a course reversal occurred between them.

section, with a possible significant change only in the early Pleistocene.

## SUMMARY AND CONCLUSIONS

We achieved the basic objective at Site 487 by penetrating the 171-meter-thick supracrustal sedimentary sequence and bottoming in basalt, presumably oceanic basement. Oldest sediments recovered in Hole 487 were dated as late Miocene, slightly younger than the middle Miocene age attributed to oceanic crust at this location by Lynn and Lewis (1976) on the basis of magnetic anomalies. We regard this age agreement as reasonable, considering the paucity of fauna in the lowermost part of the section and possible errors in locating magnetic stripe boundaries.

The paucity of carbonate microfossil remains suggests that all sediments recovered were deposited below the CCD. Paleomagnetic polarity reversals were generally consistent with paleontological data and provided a basis for estimating ages in those parts of the sedimentary sequence where paleontological data were missing or nondiagnostic. Hole 487 paleomagnetic measurements show therefore that core orientations at this site were sufficiently stable for meaningful paleomagnetic determinations and that these data can be of significant value in establishing age-depth relationships.

Gases recovered contained no hydrocarbon indicators, nor did we find indications of gas hydrates. Gases consisted of biogenic methane, carbon dioxide, and undetermined nonhydrocarbons.

Sediments in Hole 487 consisted of an upper 105meter-thick Quaternary unit composed of hemipelagic gray mud and a lower 66-meter-thick upper Miocene-Pliocene unit composed of brown pelagic clay. These units evidence a dramatic change in depositional environment occurring sometime in the late Pliocene or early Quaternary, when the hole location began to accumulate hemipelagic sediments derived from the Mexican margin. Deposition rates of Miocene-Pliocene clays ranged from 29 m/m.y. in the lower part to 7 m/m.y. in the upper part. The decrease in sedimentation rate may reflect more intense solution as the site moved from the crest of the East Pacific Rise to lower elevations on the flank of the rise.

Quaternary mud deposition rates ranged up to 126 m/m.y. These rates reflect increasing proximity of the site to the source of continental hemipelagic sediments. If present convergence rates have persisted unchanged throughout the Quaternary, earliest hemipelagic deposition occurred at a distance of more than 100 km from the trench axis. The transport mechanism of the hemipelagic sediments is uncertain; density currents representing the distal fringes of turbidity flows originating in inner slope submarine canyons may have been responsible. If so, the density currents appear to have climbed at least 1000 meters up the outer slope of the

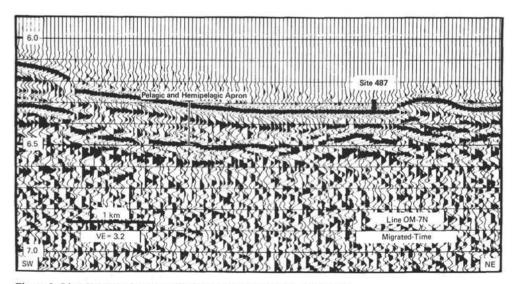


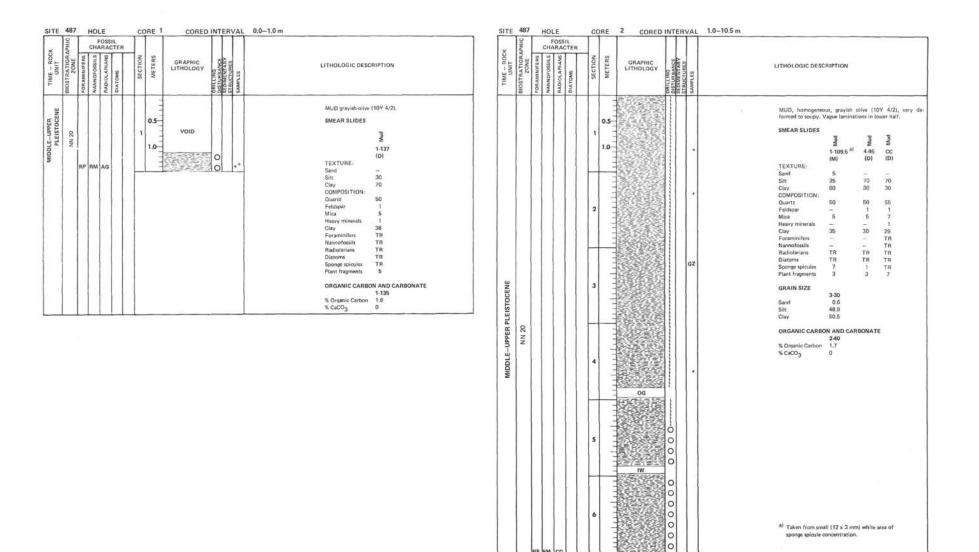
Figure 9. Line 0M-7N seismic profile 1800 meters northwest of Site 487.

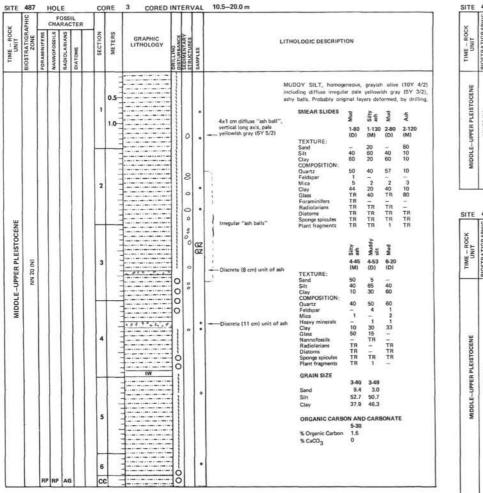
trench. Alternatively, portions of the hemipelagic sediments may have accumulated from grain-by-grain settling through the water column.

## REFERENCES

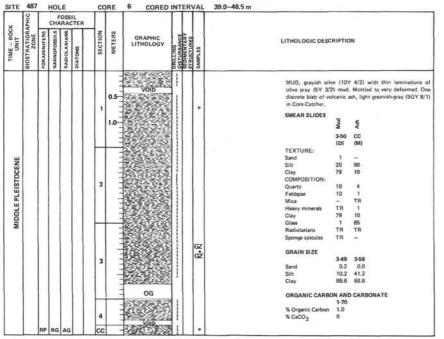
- Berggren, W. A., and Van Couvering, J. A., 1974. The Late Neogene: Amsterdam (Elsevier), p. 216.
- Boyce, R. E., 1976. Definitions and laboratory techniques of compressional sound velocity parameters and wet water content, wet bulk density and porosity parameters by gravimetric and gamma ray attenuation techniques. *In* Schlanger, S. O., Jackson, E. D., et al., *Init. Repts. DSDP*, 33: Washington (U.S. Govt. Printing Office), 931–958.
- Bukry, D., 1973. Low-latitude coccolith biostratigraphic zonation. In Edgar, N. T., Saunders, J. B., et al., Init. Repts. DSDP, 15: Washington (U.S. Govt. Printing Office), 715-735.
- Dinkelman, M. G., 1973. Radiolarian stratigraphy: Leg 16, Deep Sea Drilling Project. *In* van Andel, Tj. H., Heath, G. R., et al., *Init. Repts. DSDP*, 16: Washington (U.S. Govt. Printing Office), 747-813.
- Fairbridge, R. W., 1972. The Encyclopedia of Geochemistry and Environmental Sciences: New York (Van Nostrand), pp. 136-141.
- Hays, J. D., 1970. Stratigraphy and evolutionary trends in North Pacific deep-sea sediments. Geol. Soc. Am. Mem. 126, 185-218.
- Heath, G. R., Moore, T. C., Jr., and van Andel, Tj. H., 1977. Carbonate accumulation and dissolution in the equatorial Pacific during the past 45 million years. *In* Andersen, N. R., and Malahoff, A. (Eds.), *The Fate of Fossil Fuel CO<sub>2</sub> in the Oceans:* New York (Plenum Press), pp. 627-639.

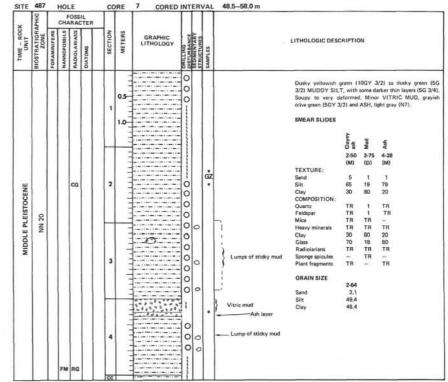
- Karig, D. E., Cardwell, R. F., Moore, G. F., et al., 1978. Late Cenozoic subduction and continental margin truncation along the northern Middle American Trench. *Geol. Soc. Am. Bull.*, 89: 265-276.
- Lynn, W. A., and Lewis, B. T. R., 1976. Tectonic evolution of the northern Cocos Plate. *Geology*, 4:718–722.
- Martini, E., 1971. Standard Tertiary and Quaternary calcareous nannoplankton zonation. In Farinacci, A. (Ed.), Proc. Second Plankt. Conf., Roma, 1970, 2: Rome (Edizeoni Tecno-Scienza), 739-785.
- Minister, J. B., and Jordan, T. H., 1978. Present-day plate motions. J. Geophys. Res., 83:5331-5354.
- Nigrini, C., 1971. Radiolarian zones in the Quaternary of the equatorial Pacific Ocean. In Funnell, B. M., and Riedel, W. R. (Eds.), *The Micropaleontology of Oceans:* Cambridge (Cambridge University Press), pp. 443-461.
- Riedel, W. R., and Sanfilippo, A., 1971. Cenozoic radiolaria from the western tropical Pacific, Leg 7. *In* Winterer, E. L., Riedel, W. R., et al., *Init. Repts. DSDP*, 7, Pt. 2: Washington (U.S. Govt. Printing Office), 1529–1672.
- Ryan, W. B. F., Cita, M. B., Rowson, M. D., et al., 1974. A paleomagnetic assignment to Neogene stage boundaries and the development of isochronous datum planes between the Mediterranean, the Pacific and Indian Oceans in order to investigate the response of the world ocean of the Mediterranean "salinity crisis." *Riv. Ital. Pal.*, 80:631-638.
- Tardy, M., 1977. Essai sur la reconstruction de l'évolution paléogéographique et structurale de la partie septentrionale du Mexique au cours du Mésozoïque et du Cénozoïque. Bull. Soc. Geol. France, (7)4.19 (no. 6):1297-1308.



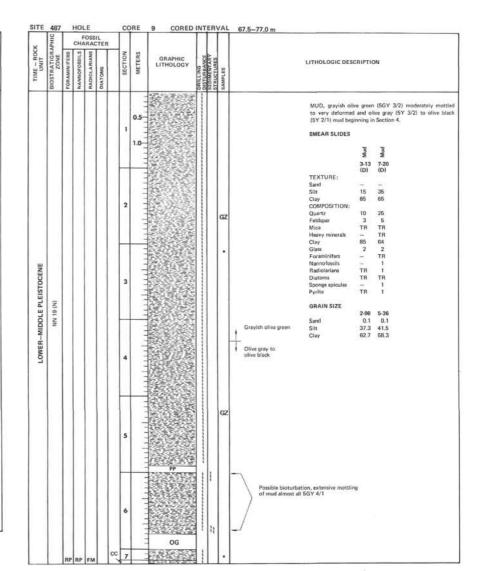


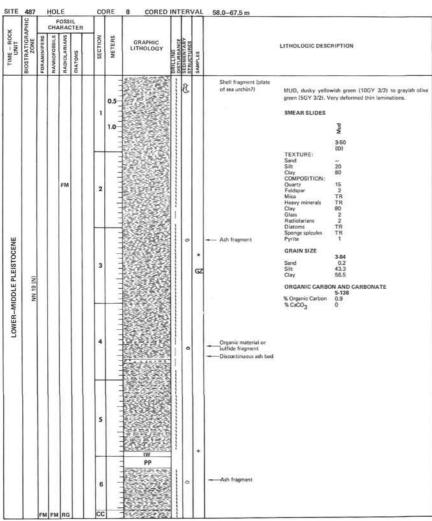
	0		F	220	II.	T	RE		NTE							-	
e .	IHd	FOSSIL				. 0											
TIME ROCK UNIT	BIOSTRATIGRAPHIC ZONE	FORAMINIFERS	NANNOFOSSILS	RADIOLARIANS	RADIOLARIANS DIATOMS		METERS	GRAPHIC LITHOLOGY	DRILLING DISTURBANCE	SEDIMENTARY	SAMPLES		LITHOLOGIC DESC	RIPTIC	DN .		
MIDDLE-UPPER PLEISTOCENE	(N) 07 NN	RF	RM	CM		1	0.5	Trace only					Trace only, MUD,	grayish (	olive (10	DY 4/2)	
						2		1						-		_	
TE	487 알		HOL	oss	IL		RE	5 CORED	NTE	R	AL	29,5-39,0 m	1000	-			
ş	APH	-	-	-	TER	-											
TIME - ROCK UNIT	BIOSTRATIGRAPHIC ZONE	FORAMINIFERS	NANNOFOSSILS	RADIOLARIANS	DIATOMS	SECTION	METERS	GRAPHIC LITHOLOGY	DRILLING	SEDIMENTARY STRUCTURES	SAMPLES		LITHOLOGIC DESCRIPTION				
			1.1														
							0.5		000				MUD, olive gray Sections 1 and 2. in grayish olive (10	Thin la	minatio	ns of al	ive gray (5Y 3/
						1			0				Sections 1 and 2.	Thin la IY 4/21 (	mination mud in S	ns of al Section	ive gray (5Y 3/ 3.
ENE						,	0.5		00				Sections 1 and 2. in grayish olive (10	Thin la	mination mud in S	ns of al	ive gray (5Y 3/ 3. B
TOCENE						1			00				Sections 1 and 2. in grayish olive (10 SMEAR SLIDES	Thin la IY 4/2) ( Po W	mination mud in S	ns of al Section	ive gray (5Y 3/ 3. B
LEISTOCENE						1			00				Sections 1 and 2. in graylah olive (10 SMEAR SLIDES TEXTURE: Sand	Thin la IY 4/2) 1 W 1-50 (D)	mination mud in S 2-132 (M) 5	Section 3-133 (D)	ive gray (5Y 3) 3. 3. 3. 3. 134 (D) –
ER PLEISTOCENE	20 (N)					1			00				Sections 1 and 2. in grayish olive (10 SMEAR SLIDES TEXTURE: Sand Silt	Thin la IY 4/2) W 1-50 (D)  30	enination mud in S 2-132 (M)	NS of al Section M 3-133	ive gray (6Y 3) 3. 8 3. 3-134.
JPPER PLEISTOCENE	NN 20 (N)			AG		_			00				Sections 1 and 2. in grayish olive (10 SMEAR SLIDES TEXTURE: Sand Silt Clay COMPOSITION:	Thin la 17 4/2) ( 1-50 (D)  30 70	mination mud in 9 2-132 (M) 5 85 10	3-133 (D)  90	ive gray (5Y 3) 3. 3-134 (D) 50
E-UPPER PLEISTOCENE	NN 20 (N)			AG		1			00			Very light gray	Sections 1 and 2. in grayish olive (10 SMEAR SLIDES TEXTURE: Sand Silt Clay COMPOSITION: Quartz	Thin la IY 4/2) 1 IV 4/2) 1 I-50 (D) - 30 70 40	mination mud in 5 2-132 (M) 5 85 10 1	ns of ol Section 3-133 (D)  10 90 2	ive gray (5Y 3. 3. 3-134 (D) 50 50 40
DDLE-UPPER PLEISTOCENE	(N) 20 (N)			AG		_			00		GZ	Very light grav (NS) sah	Sections 1 and 2. in grayish olive (10 SMEAR SLIDES TEXTURE: Sand Silt Clay COMPOSITION:	Thin la 17 4/2) ( 1-50 (D)  30 70	mination mud in 9 2-132 (M) 5 85 10	3-133 (D)  90	ive gray (5Y 3 3. 3-134 (D)  50 50 50 50 7R
MIDDLE-UPPER PLEISTOCENE	(N) 20 (N)			AG		_			00		GZ	Very light gray (N8) sch	Sections 1 and 2. in grayish olive (10 SMEAR SLIDES TEXTURE: Sand Silt COMPOSITION: Quertz Feldspar Fieldspar Mica Heavy minerals	Thin la IY 4/2) 1 I-50 (D) - 30 70 40 40 25 25	mination mud in 5 2-132 (M) 5 85 10 1 - - TR	ns of ol Section 3-133 (D) - 10 90 2 2 TR 6	ive gray (5Y 3) 3. 3-134 (D) 50 50 50 40 3 TR 2
MIDDLE-UPPER PLEISTOCENE	NN 20 (N)			AG		_			00			Very light gray (NB) sah	Sections 1 and 2. in grayish olive (10 SMEAR SLIDES TEXTURE: Sand Silt Clay COMPOSITION: Quertz Feldspar Mice	Thin la IY 4/2) 1 1-50 (D) - 30 70 40 40 25	mination mud in 5 2-132 (M) 5 85 10 1 - -	ns of ol Section 3-133 (D) - 10 90 2 2 TR	ive gray (5Y 3. 3. 3-134 (D)  50 50 50 50 7TR
MIDDLE-UPPER PLEISTOCENE	NN 20 (N)			AG		_			00		GZ	Very light gray (N8) sah	Sections 1 and 2. in grayish olive (10 SMEAR SLIDES TEXTURE: Sand Clay COMPOSITION: Quartz Feldspar Mica Heavy minerals Clay Glass Sansonistis	Thin la 14 4/2) 1 1450 (D) - 30 70 40 40 25 10 - - - - -	mination mud in S 2-132 (M) 5 85 10 1 - TR 10 94 -	ns of ol Section 3-133 (D) - 10 90 2 2 TR 6 90 - -	ive grav (5Y 3) 3. <b>B</b> 3-134 (D) - 50 50 50 40 3 TR 2 50 5 5 5 7 R
MIDDLE-UPPER PLEISTOCENE	(N) OZ NN			AG		_		IW PP	00		GZ	Very light gray (N6) esh	Sections 1 and 2. in grayith olive (10 SMEAR SLIDES Sand Sand Clay COMPOSITION: Quartz Feldspar Nics Clay Relay minerals Clay Sansofostils Nanofostils Radiolarians	Thin la IY 4/2) 1 I-50 (D) - 30 70 40 40 25 25	mination mud in S 2-132 (M) 5 85 10 1 - - TR 10 94 - -	ns of ol Section 3-133 (D) - 10 90 2 2 TR 6 90 - TR	live grav (6Y 3) 3.
MIDDLE-UPPER PLEISTOCENE	NN 20 (N)			AG		_			00		GZ	Very light gray (N6) sah	Sections 1 and 2. in grayish olive (10 SMEAR SLIDES TEXTURE: Sand Slit Clay COMPOSITION: Quartz Feldspar Heavy minerals Clay Glass Heavy minerals Clay Glass Heaving States (1) States (1)	Thin la 14 4/2) 1 1450 (D) - 30 70 40 40 25 10 - - - - -	mination mud in S 2-132 (M) 5 85 10 1 - TR 10 94 -	ns of ol Section 3-133 (D) - 10 90 2 2 TR 6 90 - -	ive grav (5Y 3) 3. <b>B</b> 3-134 (D) - 50 50 50 40 3 TR 2 50 5 5 5 7 R
MIDDLE-UPPER PLEISTOCENE	(N) 0Z NN			AG		_			00		GZ	Very light gray (NB) sah	Sections 1 and 2. in grayith olive (10 SMEAR SLIDES Sand Sand Clay COMPOSITION: Quartz Feldspar Nics Clay Relay minerals Clay Sansofostils Nanofostils Radiolarians	Thin la 14/2) ( 150 (D) - 30 70 40 25 10 - TR - TR -	mination mud in S 2-132 (M) 5 85 10 1 - - TR 10 94 - - - -	ns of ol Section 3-133 (D) - 10 90 2 2 TR 6 90 - TR - TR -	vive grav (SY 3) 3. PMW 3.134 (D) - 50 50 50 50 50 50 50 50 50 50 77R 77R 77R 77R
MIDDLEUPPER PLEISTOCENE	NN 20 (N)			AG		2			00		GZ	Very light gray (NB) sah	Sections 1 and 2. in grayith olive (10 SMEAR SLIDES TEXTURE: Sand Clay COMPOSITION: Quartz Feldspar Mics Clay Clay Clay Class Nannofosilis Radiolarians Diatoms Diatoms Diatoms	Thin la la 1/17 4/21 - 1/17 4/21 - 1/17 4/21 - 1/17 1/17 1/17 1/17 1/17 1/17 1/17 1	mination mud in S 2-132 (M) 5 85 10 1 - - TR 10 94 - - - -	ns of old Section 3-133 3(D) 	ive gray (SY 3/ 3.) PWW 3-134 (D) - 50 50 40 3 7R 2 50 50 50 50 7R 7R 7R 7R
MIDDLE-UPPER PLEISTOCENE	NN 20 (N)			AG		2			00		GZ	Very light gray (N8) ash	Sections 1 and 2. in grayith olive (10 SMEAR SLIDES Site Sand Site Clay COMPOSITION: Quartz Compositions Clay Clay Clay Clay Clay Clay Clay Clay	Thin la 14/2) ( 150 (D) - 30 70 40 25 10 - TR - TR -	mination mud in S 2-132 (M) 5 85 10 1 - - TR 10 94 - - - -	ns of old Section 3-133 3(D) 	ive gray (SY 3/ 3.) PWW 3-134 (D) - 50 50 40 3 7R 2 50 50 50 50 7R 7R 7R 7R
MIDDLE-UPPER PLEISTOCENE	NN 20 (N)		RP	AG		2			00		GZ	Very light gray (N8) ash	Sections 1 and 2. in graylah olive (10 SMEAR SLIDES TEXTURE: Sand Silt Clay COMPOSITION: Quartz Feldspar Mica Clay Clay Clay Clay Clay Clay Clay Cla	Thin la la 197 4/21 1 1450 (D)	mination mud in S 2:132 (M) 5 85 10 1 - - TR 10 94 - - - - -	ns of old Section 3-133 3(D) 	ive grav (GY 3) 3. <b>PWW</b> 3.134 (D) - 50 50 40 3 TR 2 50 50 50 7 R TR TR TR

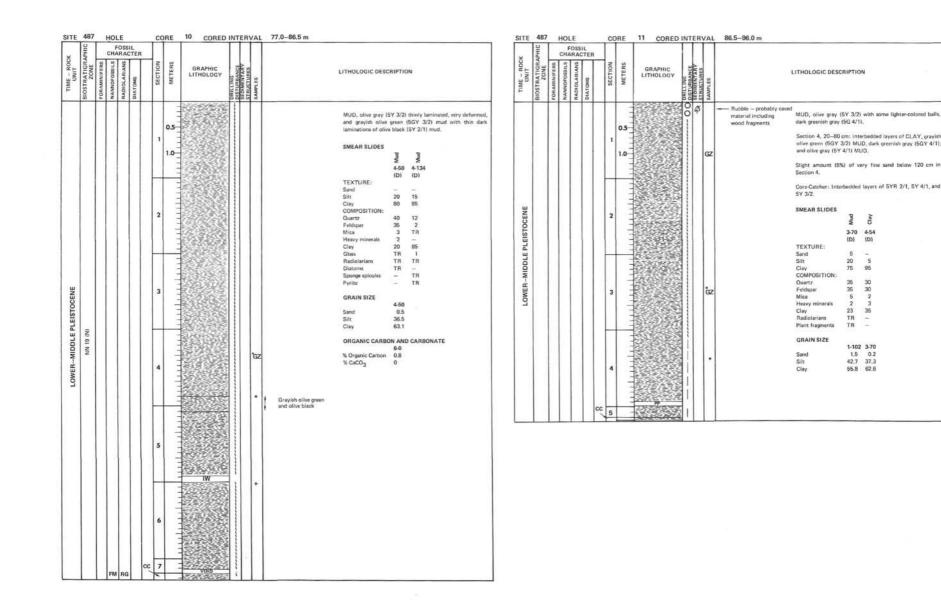


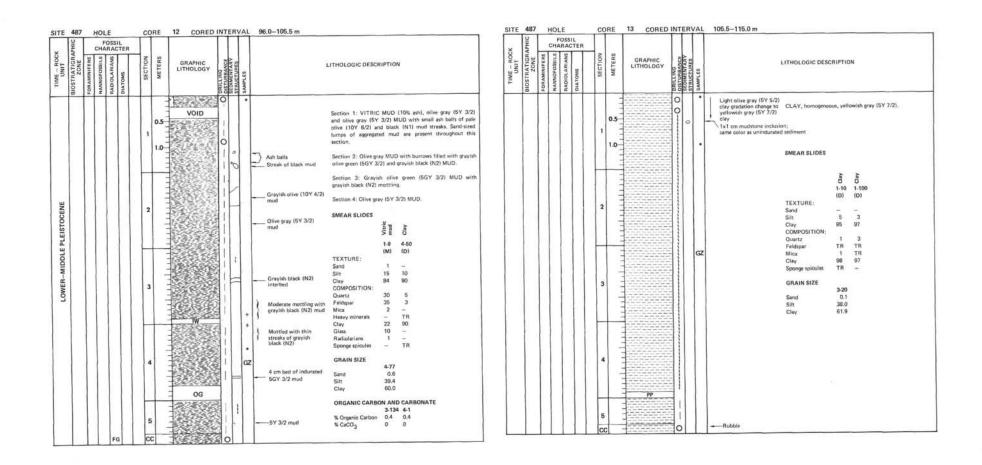


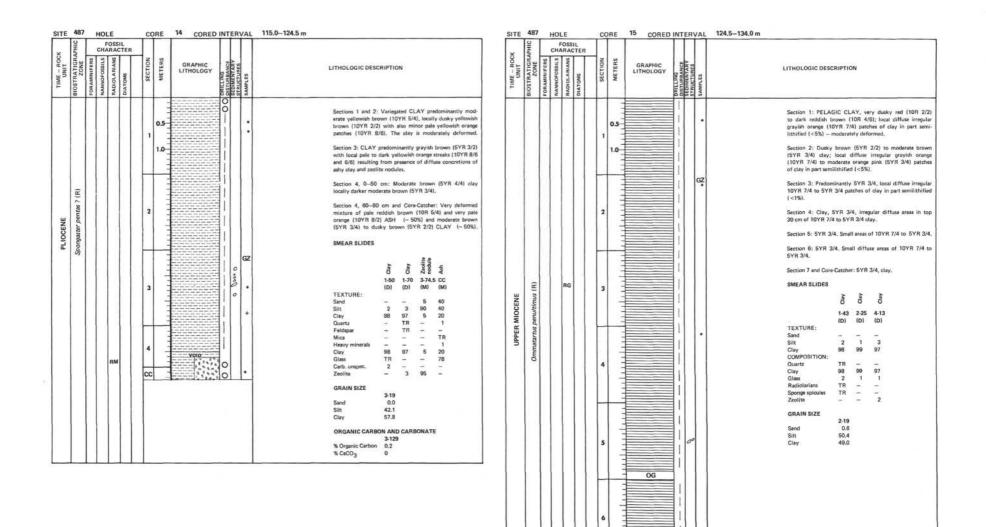
SITE 487



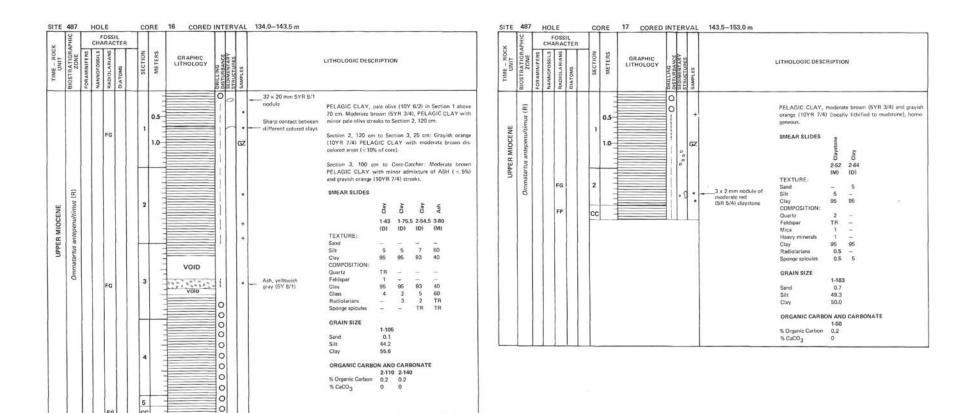


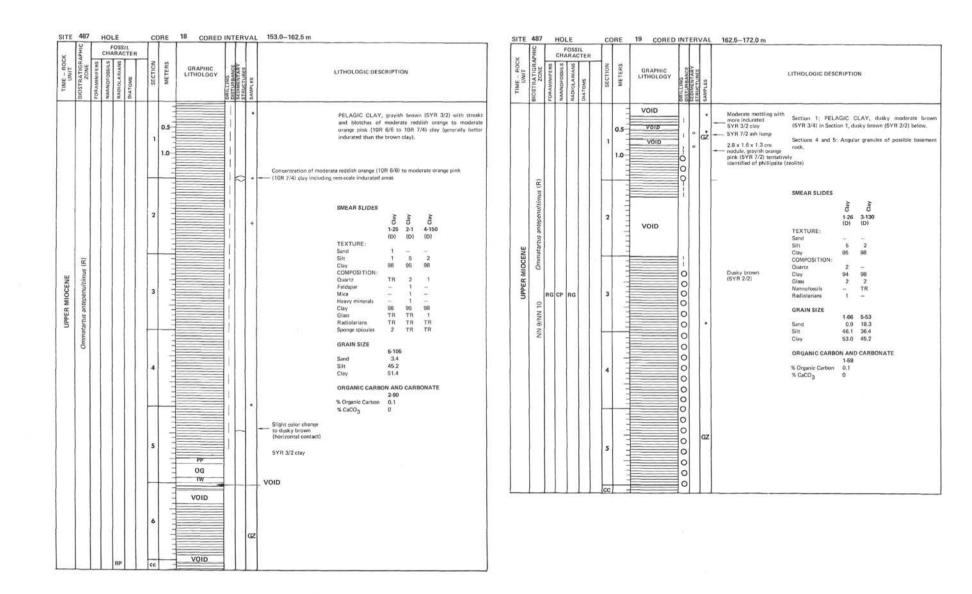






7 CC





#### Drientation Graphic Represent Graphic Represen cm 0-100 intermixed by drilling. Thin Section Description M 0 aphyric basalt. ۵ 0 IA @ 6 **1**B 00 0 10 ... 60 3 00 50clays. 00 6 0 00 00 10 Macroscopic Description 0 0 11 recovered in Core 20. . Thin Section Description 0 60 clase-olivine basalt. 12 2 . 9 60 13 100-6 14 Void 10 15 Ce 16 00 17 Macroscopic Description 18 (phillipsite).

21/1

20/2

SITE 487, CORE 20, SECTION 1, 172.0-173.5 m

#### Macroscopic Description

Fine-grained plagioclase-olivine phyric to aphyric basalt, Small variolites present in Pieces 7, 11, 12, 13, 15, and 16; glass present only in one piece of Section 2. Pieces 4, 5, and 6 are aphyric. Plagioclase phenocrysts form up to 5% of the basalt, and are up to 4 mm across. Olivine phenocrysts are rare (0-1%), up to 2 mm across, and are often altered to light orange secondary minerals. The basalt is slightly to moderately altered throughout, with brown alteration zones rimming fractures. No interbedded sediments were recovered; granular material at 122-150 cm is probably drilling rubble composed of sediment and small basalt fragments which are stratigraphically out of place and

16-20 cm (Piece 3), 43-49 cm (Piece 8), 63-66 cm (Piece 10), and 81-86 cm (Piece 12): Sparsely phyric plagioclase-olivine basalt to

- Texture: Sparsely porphyritic, with intersertal groundmass (Piece 8 is aphyric and intersertal).
- Phenocrysts: Plagioclase TR-5% (1-4 mm); olivine 0-TR% (up to 1.5 mm); glomeroporphyritic clusters of plagioclase and olivine, often somewhat resorbed and rounded; plapioclase phenocrysts often contain inclusions of glass and rarely euhedral chrome spinel.
- Groundmass: Olivine 3-10% (0.02-0.1 mm), euhedral to subhedral, occasionally at centers of clusters of radiating plagioclase laths;
- plagioclase 25-40% (0.05-0.3 mm), euhedral to subhedral laths, acicular needles, rarely skeletal; clinopyroxene 20-35% (up to 0.3 mm), generally very fine-grained, often as dendritic intergrowths with titanomagnetite dust and minute plagioclase needles, occasionally skeletal; titanomagnetite 2% (up to 0.05 mm), dust and small skeletal crystals; glass 14-36%, partially altered to palagonite and

Vesicles: <1-1% (up to 0,2 mm), generally partially filled by clays. Alteration: Palagonite (up to 5%) and clays ( < 1%) replacing glass, and iddingsite ( < 1%) and minor clays partially replacing olivine.

SITE 487, CORE 20, SECTION 2, 173,5-181,5 m

General description given in Section 1, Small variolites present in Pieces 1C, 2, 3, 4, 5, and 6 (25-75 cm); Piece 9 (88-91 cm) is the only glass

68-70 cm (Piece 6) and 81-84 cm (Piece 8): Sparsely phyric plagio-

Texture: Porphyritic with an intersertal groundmass.

Phenocrysts: Plagioclase 2-3% (1-4 mm); olivine <1% (up to 1 mm); glomeroporphyritic clusters of plagioclase a olivine, clusters somewhat rounded, plagioclase phenocrysts contain abundant glass inclusions and rare euhedral chrome spinel inclusions.

Groundmass: olivine 8% (up to 0.1 mm), euhedral: planioclase 30-35%. (up to 0.3 mm), suhedral to subhedral laths, acicular needles, rarely skeletal: clinopyroxene 30-35% (up to 0.2 mm), generally very fine grained, often dendritic intergrowths with titanomag-

- netite dust and minute plagioclase needles, occasionally skeletal; titanomagnetite 5-7% (up to 0.05 mm), fine-grained dust; glass 15-17%, partially palagonitized.
- Vesicles: 2%, void to partially filled by clays.

Alteration: Trace of palagonite replacing glass.


#### SITE 487, CORE 21, SECTION 1, 181.5-191.0 m


Drilling rubble, mostly basalt fragments, and clasts (rare) of zeolite


150-

CORE/SECTION

20/1

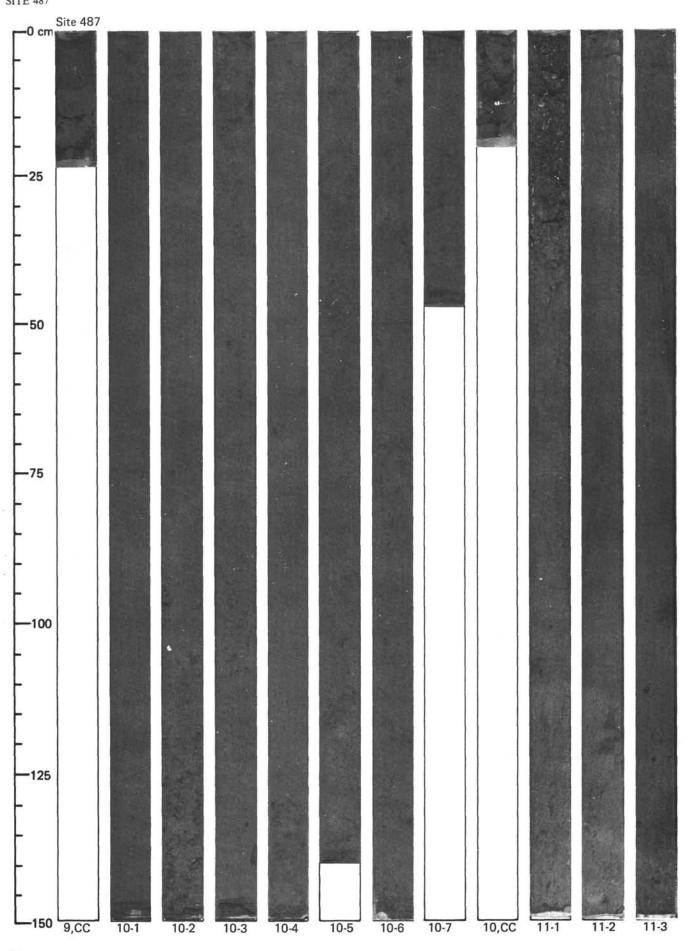







**SITE 487** 







**SITE 487** 

**SITE 487** 

